

# NGTL System and Foothills Pipelines Ltd.

CUSTOMER OPERATIONS MEETING

AUGUST 11, 2022

FOR INFORMATIONAL PURPOSES ONLY

## Welcome and Thank You for Joining Us

### Participating via WebEx:

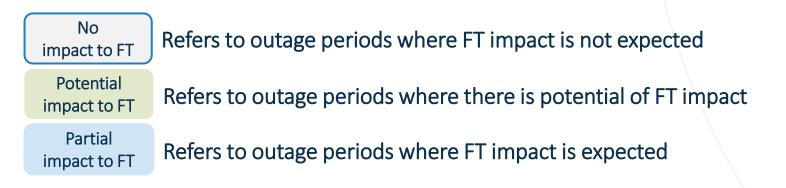
- Please sign-in through WebEx application <u>including your full name and company</u>
- To reduce background noise and improve audio quality, all WebEx participants will be placed on mute when entering the meeting
- Please submit your questions via using the raise hand function and coming off mute or the chat function and we will answer at the best possible opportunity

## Forward Looking Information

This presentation includes certain forward-looking information. Statements that are forward-looking are based on certain assumptions and on what we know and expect today and generally include words like anticipate, expect, believe, may, will, should, estimate or other similar words.

The information provided is for informational purposes only and is not to be relied upon for any other purpose whatsoever. The information is based upon certain assumptions that may or may not be accurate, and therefore is subject to various risks and uncertainties. TC Energy shall not be liable for damages sustained as a result of any use or reliance on such information.

The outages listed in this presentation are not an exhaustive list. Outage date, duration, and impact may be subject to change. Refer to the Daily Operating Plan (DOP) for all planned outages with potential service impact.



### **Important Notes**

Outage information in this presentation may not be accurate beyond the August 11, 2022 NGTL/Foothills Customer Operations (WebEx only) meeting For current outage information, please refer to the most recent Daily Operating Plan (DOP) on <u>my.TC Customer Express</u>

01010

This meeting covers operational and projectrelated topics on the NGTL and Foothills systems. For information on focused Commercial and Regulatory topics, please contact your Marketing Representative



### **Sun Awareness**

Sun protection is important every day regardless of weather or time of year. Anyone can be at risk for skin cancer and sun damage to their skin if proper protection measures are not taken.

### 5 ways you can stay safe in the sun



Wear protective clothing (long sleeve shirts, hats).



Use sunscreen - the more protection the better! Apply it throughout the day.



Limit your time in the sun between 10 a.m. and 4 p.m. as these are peak hours.

Wear sunglasses.

<mark>-</mark> s

Sit in the shade at regular intervals.

# Agenda



- 1. Projects Update
- 2. Review of July Operations
- 3. Review of DOP Outages
- 4. Verbal Updates / Q&A

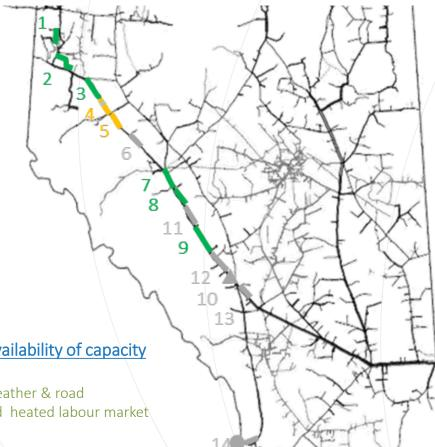
# Project Updates

FOR INFORMATIONAL PURPOSES ONLY

### 2021 Expansion Project Update – ISD Summary

There are **no changes** to the estimated in-service dates of the capacity scenarios since last update.

100% scenario —			
90% scenario	All 2021 SXP facilities including Colt and 3km of pipeline adjacent to Little Smoky River that connects to DVN/DVS	Q1 2023	
65% scenario	Both Deep Valley North and Deep Valley South (no Colt)	Expected October 2	2022
	One of Deep Valley North or South and no Colt	Likely during Septe	mber-October
30% scenario ——	No Deep Valley North or South and no Colt	In Service	All scenarios and availab remains subject to: Ground conditions, weathe access/conditions, and hea



*Note:* EDML/Clearwater/WestPath 2022 capacity requires 100% of NGTL 2021 Expansions to be in service

## 2021 Expansion Project Update

#### Facilities already in-service (Map I.D. # 1, 2, 3, 8, 9)

#### Deep Valley North (DVN) (Map I.D. # 4)

- Section 4 in service
- Section 1 & 3 completed
- Section 2 continue to work on anomaly digs
  - Section 2 mobilized July 15 (inside Caribou Zone)
- Leave To Open CER filing late August
- ISD September 2022/early October 2022

#### Deep Valley South (DVS) (Map I.D. # 5)

- Activities remaining: Hydrotest, caliper, anomaly digs and commissioning
  - Remediation of obstructions ongoing
  - Hydrotest to commence late August
- ISD expected October 2022

Colt & 3km of Pipe adjacent to the Little Smoky River that connects DVN/DVS (Map I.D. # 5 and Map I.D. #4/5)

- De-risking activities continue
- ISD expected Q1 2023

Availability of capacity remains subject to: Ground conditions, weather & road access/conditions, and heated labour market

Project team continues to evaluate opportunities to expedite construction safely and in compliance with applicable regulatory requirements

### $\bigcirc$

### Other Project Updates – ISD Summary

#### NGTL Projects: No changes to estimated in-service dates since last update

Edson Mainline Expansion	ISD Nov 2022
North Corridor Expansion	Bear Canyon, North Star, Red Earth, Hidden Lake North U/A (ISD Apr 2023)
Intra-Basin Expansion	Sunrise, Saturn, Saddle Hills U/A (ISD Nov 2023) Emerson Creek C/S <b>(ISD April 2024)</b>
WestPath 2022/2023	ABC and Raven ( <b>ISD Nov 2022</b> ) Turner Valley, Lundbreck and Longview ( <b>ISD Nov 2023</b> )

FH Projects: Note below adjustment to Yahk Section Loop ISD. No change to Elko Section Loop

Yahk Section Loop	ISD Dec 2022, with potential for Jan 2023 ISD DOP updated to reflect December 2022 ISD							
Elko Section Loop	ISD Nov 2023							

### Other Project Updates – NGTL

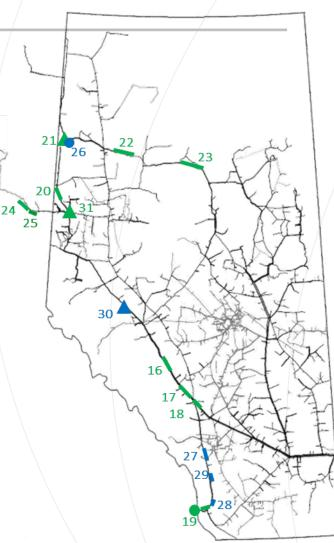
#### **Edson Mainline Expansion**

- Elk River (Map I.D. # 16) mainline construction on track to meet ISD
- Alford Creek (Map I.D. # 17) mainline construction on track to meet ISD
- ISD November 2022

### North Corridor Expansion (Bear Canyon (Map I.D. # 20), North Star (Map I.D. # 22), Red Earth(Map I.D. # 23), Hidden Lake North U/A (Map I.D. #21))

- Camp site preparation ongoing, mainline construction commencing in Q3 2022
- Construction plans continue to be assessed to mitigate risks around Caribou Restrictive Activity Period (RAP) on sections of Red Earth
  - All sections are required to be in service for full NCE capacity
- Hidden Lake North Unit Addition on track
- ISD April 2023

Note: EDML/Clearwater/WestPath 2022 capacity requires 100% of NGTL 2021 Expansions to be in service





## Other Project Updates – NGTL

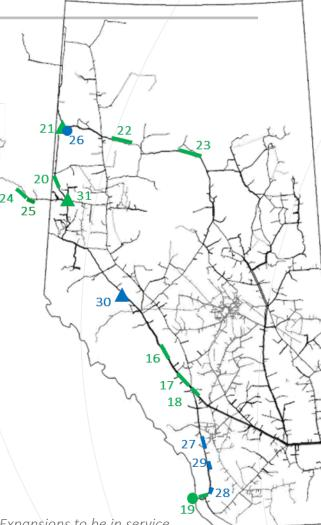
Intra-Basin Expansion (Sunrise (Map I.D. # 24), Saturn (Map I.D. # 25), Emerson Creek C/S (Map I.D. #30), Saddle Hills U/A (Map I.D. #31))

- Pending BC OGC permits continue consultation with Rightsholder
- ISD November 2023
- Emerson Creek C/S construction commenced in July (ISD April 2024)

### West Path 2022/2023

- Raven (Map I.D. # 18) / ABC (Map I.D. # 19) Mainline construction on track
  - ISD November 2022
- Turner Valley (Map I.D. # 27) /Lundbreck (Map I.D. # 28) /Longview (Map I.D. # 29)
  - CER issued Recommendation report in May 2022. On July 19, 2022, NGTL received notice that the Governor in Council (GIC) decision to grant the Certificate of Public Convenience and Necessity for the NGTL West Path 2023 project had been delayed by 3 months
  - Working closely with other federal agencies to provide the required information for outstanding permits and land rights
  - ISD November 2023

*Note:* EDML/Clearwater/WestPath 2022 capacity requires 100% of NGTL 2021 Expansions to be in service





### Other Project Updates – FH

### West Path 2022/2023

- Yahk (Map I.D. # 1)
  - Construction commenced July 15
  - ISD earliest December 2022, potentially into January 2023
    - This delay is not expected to further impact pending contracts that are impacted by the delay in the full completion of 2021 SXP
- Elko (Map I.D. # 2) Clearing commenced July 2022 and is proceeding to plan
  - Working closely with municipal and federal agencies to provide the required information for outstanding permits and land rights
  - ISD November 2023

*Note:* WestPath 2022 capacity requires 100% of NGTL 2021 Expansions to be in service

**MOYIE No.2B CS** 

CROWSNEST No.1 CS

ELKO No.2A CS

# Review of July Operations

FOR INFORMATIONAL PURPOSES ONLY

### **Crawling Valley Compressor Station Maintenance**

#### **Background:**

- Planned Crawling Valley Compressor Station Maintenance: July 11 24
- Capability communicated in DOP: 143 10<sup>6</sup>m<sup>3</sup>/d
- Service Allowable:
  - Lower EGAT: Partial IT-D, 100% FT-D

Bulletin Date	Effective Service Allowable Comments				
July 6	July 11 (08:00 MST)	Partial IT-D, 100% FT-D (143) (Lower EGAT)	Bulletin issued		
	July 14	Partial IT-D, 100% FT-D (146) (Lower EGAT)	Authorization level increased from 143 $10^{6}$ m <sup>3</sup> /d to 146 $10^{6}$ m <sup>3</sup> /d		

Partial IT-D, 100% FT-D (Lower EGAT) remains in place due to the NPS 36 EASML Loop 2 Pipeline Maintenance





### NPS 36 Eastern Alberta System Mainline Loop 2 Pipeline Maintenance



#### Background:

- Planned NPS 36 EASML Loop 2 Pipeline Maintenance: July 19 27
- Capability communicated in DOP: 140 10<sup>6</sup>m<sup>3</sup>/d
  - Increased in DOP from 135  $10^6$ m<sup>3</sup>/d to 140  $10^6$ m<sup>3</sup>/d on July 14
- Service Allowable:
  - Lower EGAT: Partial IT-D, 100% FT-D

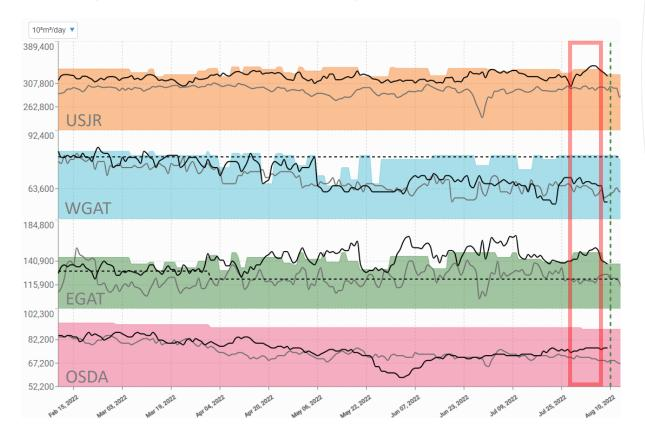
Bulletin Date	Effective Date	Service Allowable	Comments
	July 19	Partial IT-D, 100% FT-D (140) (Lower EGAT)	Start of NPS 36 EASML Loop 2 Pipeline Maintenance
July 26	July 28 (08:00 MST)	Partial IT-D, 100% FT-D (Lower EGAT)	NPS 36 EASML Pipeline on track to be completed on schedule. However, Partial IT-D, 100% FT-D (Lower EGAT) remains in place as a result of current demands on the system



## End of July – EGAT



EGAT was unrestricted before the Crawling Valley outage, so why did EGAT remain at Partial IT-D when there were no outages communicated following the NPS 36 EASML Pipeline Maintenance work?



#### **Higher Ambient Temperatures**

• High ambient temperatures across the province resulting in lower system throughput efficiency

#### Higher Intra-provincial demand

 Higher NEDA demand due to hot temperatures across the province resulting in higher flows up the NLAT

### EGAT capability not expected to be sufficient to accommodate flows observed in early July

 EGAT flow reached a high of 168 10<sup>6</sup>m<sup>3</sup>/d just prior to the Partial IT-D coming into place for Crawling Valley. With the above factors, NGTL did not expect to have adequate capability to meet demands if they returned to previously observed levels



## End of July – Linepack and USJR Pressures

Why are pressures so high? Why aren't you implementing a restriction?

High Pressures are most commonly a result of:

#### Throughput Constraints (Bottlenecks or Outages)

- Resolved by implementing service restrictions
  - Service reduced to the capability of the system bottleneck to ensure a balance of supply and demand upstream and downstream of the bottleneck

#### High System Linepack

- Resolved by changing tolerance, requesting OBA locations to hold gas, and/or linepack sale
  - Helps create a net draft on the system
- <u>NOT</u> resolved by implementing service restrictions
  - Will not result in a net draft on the system as supply/demand accounts need to balance

High pressures at the end of July were due to high system linepack



## **Review of DOP Outages** From DOP as of Wednesday August 10

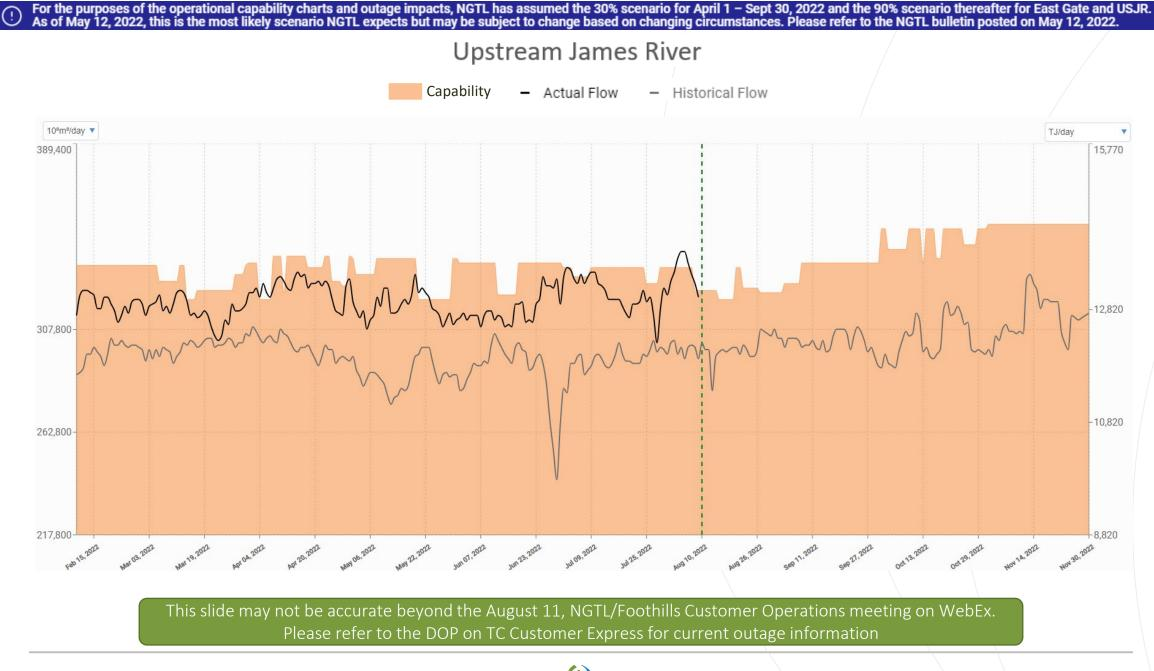
### Daily Operating Plan (DOP) – Current Assumptions

- No change to facility assumptions since the Customer Operations Meeting on July 7, 2022
- April 1, 2022 through to September 30, 2022 assume all 2021 expansion facilities are in-service with the exception of the Deep Valley and Colt sections (comparable to 30% of the project's total capability on a design capacity basis)
- Beyond October 1, 2022 assumes all 2021 expansion facilities are in-service with the exception of the Colt section (comparable to 90% of the project's total capability on a design capacity basis)

Outages and/or maintenance work is posted to the DOP if there is reasonable expectation that the event could or will result in a change to service authorization levels.

Optimization efforts are ongoing and we will continue focus on safety, optimizing system capacity, and minimizing outage impacts.





For the purposes of the operational capability charts and outage impacts, NGTL has assumed the 30% scenario for April 1 – Sept 30, 2022 and the 90% scenario thereafter for East Gate and USJR. As of May 12, 2022, this is the most likely scenario NGTL expects but may be subject to change based on changing circumstances. Please refer to the NGTL bulletin posted on May 12, 2022.

### Upstream James River Receipt Area (USJR)

No impact to FT Partial impact to FT

Potential

impact to FT

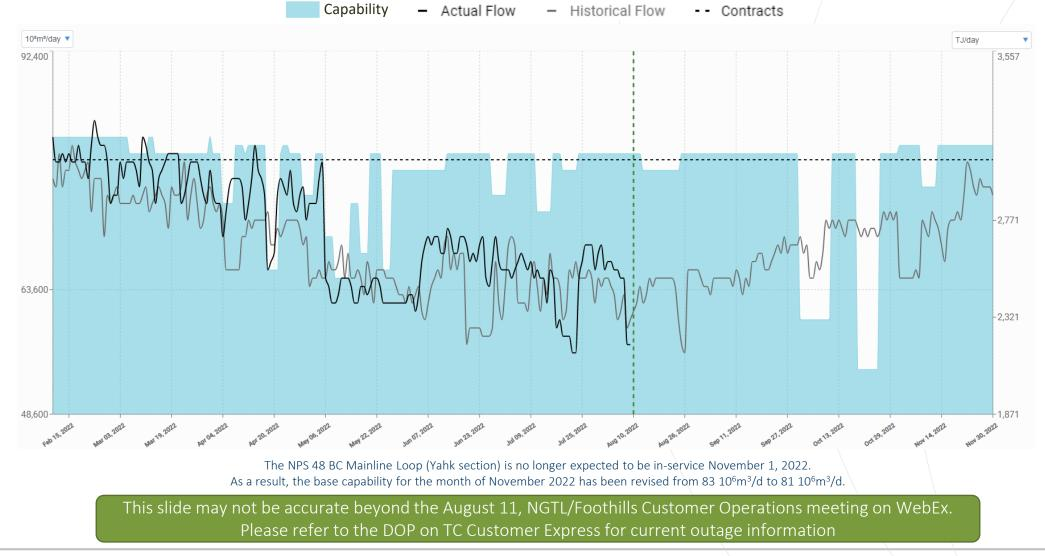
Outage Description	Start	End	USJR Outage Capability (10⁵m³/d)	USJR Impact (10 <sup>6</sup> m <sup>3</sup> /d)	Area Outage Capability (10 <sup>6</sup> m³/d)	Outage Area Typical Flows (10 <sup>6</sup> m³/d)	Service Allowable Location/Area
Berland River B2 – Compressor Station Maintenance	8-Aug-22	19-Aug-22	325	10	N/A	280-320	Potential impact to FT-R USJR
Berland River – Compressor Station Maintenance	15-Aug-22	<mark>19-Aug-22</mark>	321	14	N/A	280-320	Potential impact to FT-R USJR
Latornell – Compressor Station Maintenance	22-Aug-22	27-Aug-22	326	9	216	165-205	Potential impact to FT-R USJR U/S of Berland*
Otter Lake A1 – Compressor Station Maintenance	27-Aug-22	2-Sep-22	324	11	N/A	280-320	Potential impact to FT-R USJR
Woodenhouse C3 – Compressor Station Maintenance	27-Aug-22	2-Sep-22	324	11	N/A	280-320	Potential impact to FT-R USJR
Hidden Lake North – Compressor Station Maintenance	28-Aug-22	7-Sep-22	328	7	205	160-190	Potential impact to FT-R USJR U/S of Latornell
Otter Lake – Compressor Station Maintenance	3-Oct-22	8-Oct-22	343	9	N/A	280-320	Potential impact to FT-R USJR
Saddle Hills B3 – Compressor Station Maintenance	13-Oct-22	13-Oct-22	337	15	214	160-190	Potential impact to FT-R USJR U/S of Latornell
Paul Lake – Compressor Station Maintenance	17-Oct-22	18-Oct-22	339	13	N/A	280-320	Potential impact to FT-R USJR
Alces River – Compressor Station Maintenance	17-Oct-22	18-Oct-22	340	12	N/A	280-320	Potential impact to FT-R USJR
Clearwater – Compressor Station Maintenance	25-Oct-22	28-Oct-22	345	7	N/A	280-320	Potential impact to FT-R USJR

\*Risk to FT-R expected to be within a subset of USJR only. If adequate downstream IT-D exists to offset an FT-R curtailment, area of IT-D curtailment could include portions of segments 7, 8, and 9 based on hydraulic equivalency analysis and location of the bottleneck.

This slide may not be accurate beyond the August 11, NGTL/Foothills Customer Operations meeting on WebEx. Please refer to the DOP on TC Customer Express for current outage information

### Alberta-B.C. Border

(includes both NGTL and Foothills BC outages)



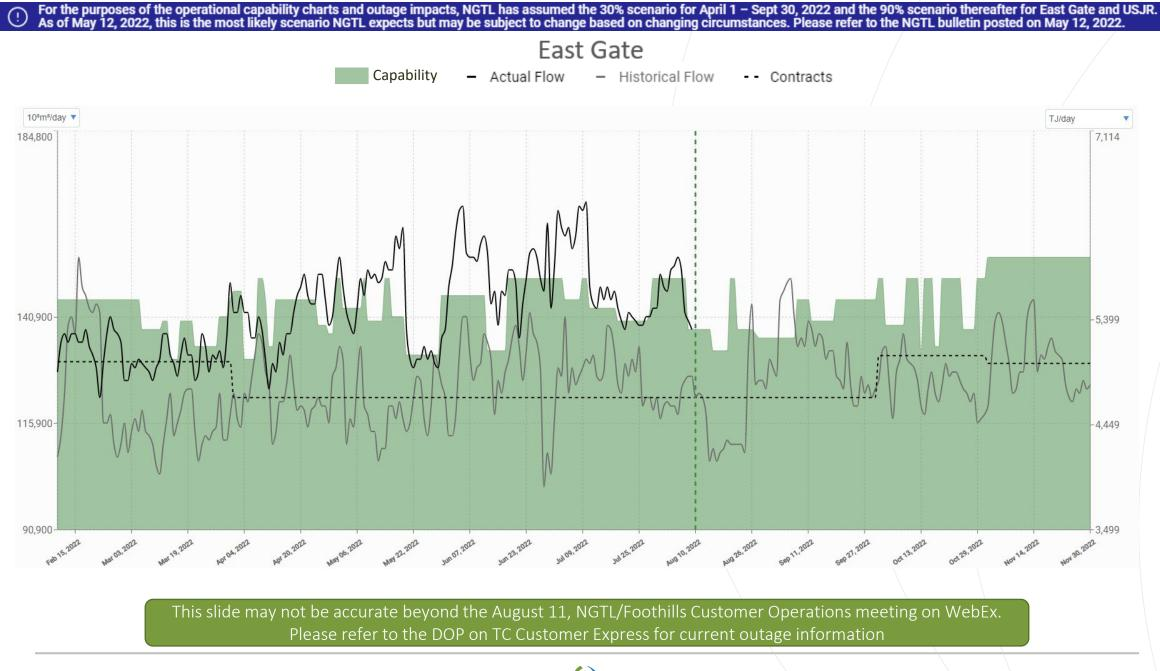
For the purposes of the operational capability charts and outage impacts As of May 12, 2022, this is the most likely scenario NGTL expects but	cts, NGTL has as: may be subject to	sumed the 30% so change based o	cenario for April 1 n changing circum	– Sept 30, 2022 Istances. Pleas	2 and the 909 e refer to the	6 scenario thereafter for East NGTL bulletin posted on May	Gate and USJR. / 12, 2022.
West Gate Delivery Area (WGAT) Foothills Zone 8 (FHBC)	imp	No bact to FT	Potential impact to FT	Partial impact to FT			
Outage Description	Start	End	Capability/ Allowable (10 <sup>6</sup> m³/d)	Impact (10 <sup>6</sup> m <sup>3</sup> /d)	System	Service Allowable Loo	cation/Area
NPS 36 BC Mainline – Pipeline Modifications*	13-Aug-22	24-Aug-22	78	2	I FHR	Potential Impact to FT Alberta/BC Border Foothills BC	
NPS 42 Western Alberta System Mainline Loop – Pipeline Maintenance	ne Maintenance 1-Oct-22 10-Oct-22		60	20	NGTL	Potential Impact to FT-D Alberta/BC and Alberta/Montana Borders	
NPS 36 BC Mainline – Pipeline Maintenance	19-Oct-22	25-Oct-22	54	26	FHBC	Potential Impact to FT Alberta/BC Border Foothills	s BC
NPS 36 WAS Mainline – Pipeline Modifications	<del>8-Nov-22</del>	<del>19-Nov-22</del>	<del>66</del>	17	NGTL	Potential Impact to FT-D Alberta/BC Border	
Turner Valley A1 and A2 – Compressor Station Maintenance	8-Nov-22	12-Nov-22	76	<mark>5</mark>	NGTL	Potential Impact to FT-D Alberta/BC and Alberta/Mc	ontana Borders

\*Aligned with downstream maintenance that is expected to be limiting West Path capability

Note: Outages located in the USJR area show up in the WGAT table in DOP to indicate a broad area restriction could be applied to reduce flows through the bottleneck but have been excluded from this slide to avoid duplication

This slide may not be accurate beyond the August 11, NGTL/Foothills Customer Operations meeting on WebEx. Please refer to the DOP on TC Customer Express for current outage information





• For the purposes of the operational capability charts and outage impacts, NGTL has assumed the 30% scenario for April 1 – Sept 30, 2022 and the 90% scenario thereafter for East Gate and USJR. As of May 12, 2022, this is the most likely scenario NGTL expects but may be subject to change based on changing circumstances. Please refer to the NGTL bulletin posted on May 12, 2022.

East Gate Delivery Area (EGAT)						NoPotentialPartialimpact to FTimpact to FTimpact to FT		
Outage Description	Start End Capability Impac (10 <sup>6</sup> m³/d) (10 <sup>6</sup> m³/d)		Impact (10 <sup>6</sup> m <sup>3</sup> /d)	System	Service Allowable Location/Area			
Clearwater A6 – Compressor Station Maintenance	15-Aug-22	18-Aug-22	139	11	NGTL	No impact to FT-D anticipated Empress/McNeill Borders Segments 15, 16, 17, 18, 19, 20, 23, partial 21, and partial 28		
Schrader Creek – Compressor Station Maintenance	22-Aug-22	31-Aug-22	139	11	NGTL	No impact to FT-D anticipated Empress/McNeill Borders Segments 15, 16, 17, 18, 19, 20, 23, partial 21, and partial 28		
Acme – Compressor Station Maintenance	12-Sep-22	18-Sep22	140	5	FHAB	No impact to FT-D anticipated Empress/McNeill Borders Segments 15, 16, 17, 18, 19, 20, 23, partial 21, and partial 28		
Beiseker B3 – Compressor Station Maintenance	3-Oct-22	3-Oct-22	143	7	NGTL	No impact to FT-D anticipated Empress/McNeill Borders		

Note: Outages located in the USJR area show up in the EGAT table in DOP to indicate a broad area restriction could be applied to reduce flows through the bottleneck but have been excluded from this slide to avoid duplication

138

12

NGTL

28-Oct-22

25-Oct-22

This slide may not be accurate beyond the August 11, NGTL/Foothills Customer Operations meeting on WebEx. Please refer to the DOP on TC Customer Express for current outage information

Clearwater – Compressor Station Maintenance

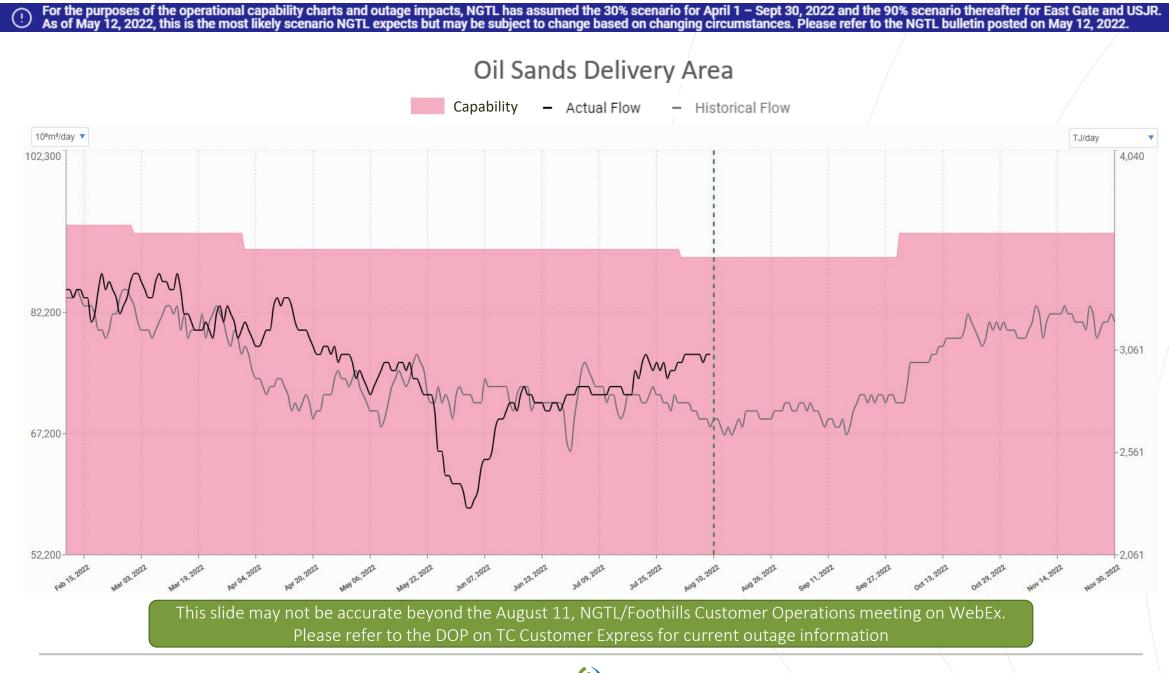


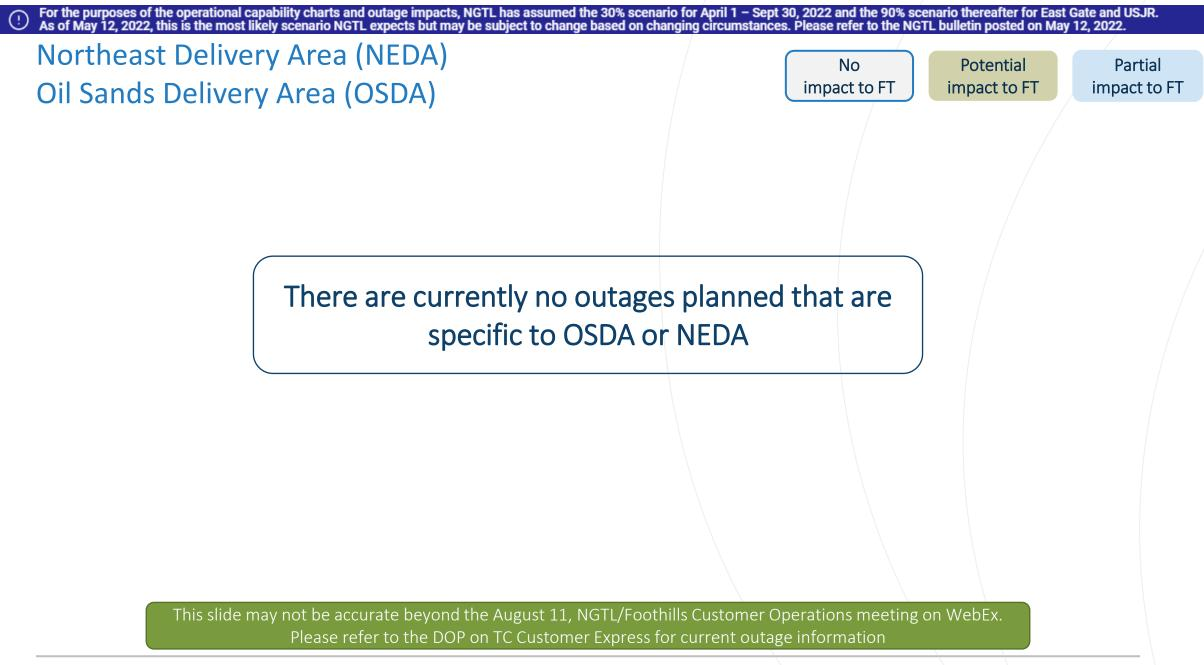
Segments 15, 16, 17, 18, 19, 20, 23, partial 21, and partial 28

No impact to FT-D anticipated Empress/McNeill Borders

For the purposes of the operational capability charts and ou As of May 12, 2022, this is the most likely scenario NGTL ex	tage impacts, N pects but may	IGTL has assu be subject to c	med the 30% so hange based o	cenario for A n changing c	pril 1 – Sept 30, 2022 and the 90% sco ircumstances. Please refer to the NGT	enario thereafter for East ( IL bulletin posted on May	Gate and USJR. 12, 2022.		
Foothills Zone 9 (FHSK)					No impact to FT	Potential impact to FT	Partial impact to FT		
Outage Description Start End Capability (10 <sup>6</sup> m <sup>3</sup> /d)					Service Allowable Location/Area				
NPS 42 Foothills Mainline Zone 9 – Pipeline Maintenance	16-Nov-22	28-Nov-22	25	FHSK	No impact to FT anticipated Monchy Border Foothills Saskatchewan				
							/		
This slide may not be accura	ite bevond t	he August '	11 NGTL/Fo	oothills Cu	ustomer Operations meeting	on WebEx			

Please refer to the DOP on TC Customer Express for current outage information





# Verbal Updates & Q&A

FOR INFORMATIONAL PURPOSES ONLY



#### **KRISTI ENG**

Supervisor, Operations Planning - West

403.920.7749

kristi\_eng@tcenergy.com




TAMMY MANZ

Manager, Gas Pipeline Implementation Projects

403.920.6330

tammy\_manz@tcenergy.com



MINH BADAU Chair, NGTL/FH Customer Ops 403.920.5804 minh badau@tcenergy.com GRANT KUNTZ

Manager, Marketing NGTL 403.920.7169 grant\_kuntz@tcenergy.com





ASHLEY INNES Director, Marketing NGTL 403.920.5574 ashley\_innes@tcenergy.com